
NOTICE!!

These documents have been scanned! Do not place un-scanned documents beneath this notice! Do not remove this notice from this file!

GPO Jacket No. 560-102 Print Order 61540 Rise Business Services, LLC Job=AZ15 5/14/2019



Box Number= AZ15048



Claim Begin-End: AMC414884-AMC414884

1 Initial Receipt



United States Department of the Interior Bureau of Land Management

Receipt

BUSINESS & SUPPORT SVCS DIV ONE N CENTRAL AVE SUITE 800 PHOENIX, AZ 85004 -4427 Phone: (602) 417-9200

No:

3345731

Transaction #: 3443504

Date of Transaction: 07/19/2015

CUSTOMER:

RODNEY FITZHUGH 7360 W. BROWN PEORIA,AZ 85345 US

LINE #	QTY	DESCRIPTION	REMARKS	UNIT PRICE	TOTAL
1	1.00	LOCATABLE MINERALS / MINING CLAIMS- NOT NEW-UNADJUD,ONE AUTH NO. ONLY / MINING CLAIM MONEY RECEIVED CASES: AMC414884/\$155.00		- n/a -	155.00
			TOTA	AL:	\$155.00

	PAYMENT INFORMATION								
NOTE: I	tems will appear on o	credit card statement as "BLM O Mining	Claim".						
1	1 AMOUNT: 155.00 POSTMARKED: N/A								
	TYPE:	CREDIT CARD	RECEIVED:	07/19/2015					
	NAME:	RODNEY FITZHUGH 7360 W. BROWN PEORIA AZ 85345 US							
	CARD NO:	XXXXXXXXXXXX6777	AUTH CODE:	705831					
	NAME ON CARD:	RODNEY FITZHUGH							
	EXPIRES:	10/2017							
	SIGNATURE:								

REMARKS		

This receipt was generated by the automated BLM Collections and Billing System and is a paper representation of a portion of the official electronic record contained therein.

Run Date: 07/23/15

DEPARTMENT OF THE INTERIOR BUREAU OF LAND MANAGEMENT MINING CLAIMS

MC Maintenance Fees Paid Through the BLM Pay Portal

CBS Receipt: 3345731

Printed For Lead File # AMC414884

Run Time: 01:44 PM

Agency Tracking ID: 1437330445

Number of BLM Serial Nr: 1

Assessment Year: 2016
Paid On: 07/19/2015

Total Amount Paid: \$155.00

Claim Name	BLM Serial No	Lead File No	Amount Paid
ELEVEN LEPRECHAUNS	AMC414884	AMC414884	\$155.00

United States Department of the Interior Bureau of Land Management

Receipt

LANDS/RECREATION & PLANNING ONE N CENTRAL AVE PHOENIX, AZ 85004 -2203 Phone: 602-417-9200

No:

2545547

Transaction #: 2624274

Date of Transaction: 04/05/2012

ENTERED INTO COMPUTER

CUSTOMER: APR 11 2012 09

RODNEY FITZHUGH 7360 W BROWN ST

PEORIA,AZ 85345-6808 US

LINE #	QTY	DESCRIPTION	REMARKS	UNIT PRICE	TOTAL
1	1.00	LOCATABLE MINERALS / MINING CLAIMS- NEW,UNADJUD, ONE OR MORE AUTH NOS / NEW MINING CLAIM PROCESSING FEE \$15 CASES: AMC414884/\$15.00		- n/a -	15.00
2	1.00	LOCATABLE MINERALS / MINING CLAIMS- NEW,UNADJUD, ONE OR MORE AUTH NOS / NEW MINING CLAIM LOCATION FEE \$34 CASES: AMC414884/\$34.00		- n/a -	34.00
3	1.00	LOCATABLE MINERALS / MINING CLAIMS- NEW,UNADJUD, ONE OR MORE AUTH NOS / NEW MINING CLAIM MAINT FEE \$140 CASES: AMC414884/\$140.00		- n/a -	140.00
			TOTA	L:	\$189.00

	PAYMENT INFORMATION							
NOTE: Ite	ms will appear on cred	lit card statement as "Bureau of Land Mgmt	CO".					
1	AMOUNT:	189.00	POSTMARKED:	N/A				
	TYPE:	CREDIT CARD	RECEIVED:	04/05/2012				
	NAME:	FITZHUGH, RODNEY 7360 W BROWN ST PEORIA AZ 85345-6808 US						
	CARD NO:	XXXXXXXXXXXX8924	AUTH CODE:	00507A				
	NAME ON CARD:	RODNEY A FITZHUGH						
	EXPIRES:	05/2014						
	SIGNATURE:							

REMARKS	
---------	--

NOTICE!!

These documents have been scanned! Do not place un-scanned documents beneath this notice! Do not remove this notice from this file!

> GPO Jacket No. 560-102 Print Order 61540 Rise Business Services, LLC Job=AZ15 5/14/2019



Box Number = AZ15048



Claim Begin-End: AMC414884-AMC414884

2 Correspondence



NO DOCUMENTS FOUND

NO DOCUMENTS FOUND NO DOCUMENTS FOUND

NOTICE!!

These documents have been scanned!

Do not place un-scanned documents beneath this notice!

Do not remove this notice from this file!

GPO Jacket No. 560-102 Print Order 61540 Rise Business Services, LLC Job=AZ15 5/14/2019



Box Number= AZ15048



Claim Begin-End: AMC414884-AMC414884

3 Transfers



NO DOCUMENTS FOUND

NO DOCUMENTS FOUND NO DOCUMENTS FOUND

NOTICE!!

These documents have been scanned!

Do not place un-scanned documents beneath this notice!

Do not remove this notice from this file!

GPO Jacket No. 560-102 Print Order 61540 Rise Business Services, LLC Job=AZ15 5/14/2019



Box Number= AZ15048



Claim Begin-End: AMC414884-AMC414884

4 Miscellaneous



NO DOCUMENTS FOUND

NO DOCUMENTS FOUND NO DOCUMENTS FOUND

NOTICE!!

These documents have been scanned!

Do not place un-scanned documents beneath this notice!

Do not remove this notice from this file!

GPO Jacket No. 560-102 Print Order 61540 Rise Business Services, LLC Job=AZ15 5/14/2019



Box Number= AZ15048



Claim Begin-End: AMC414884-AMC414884

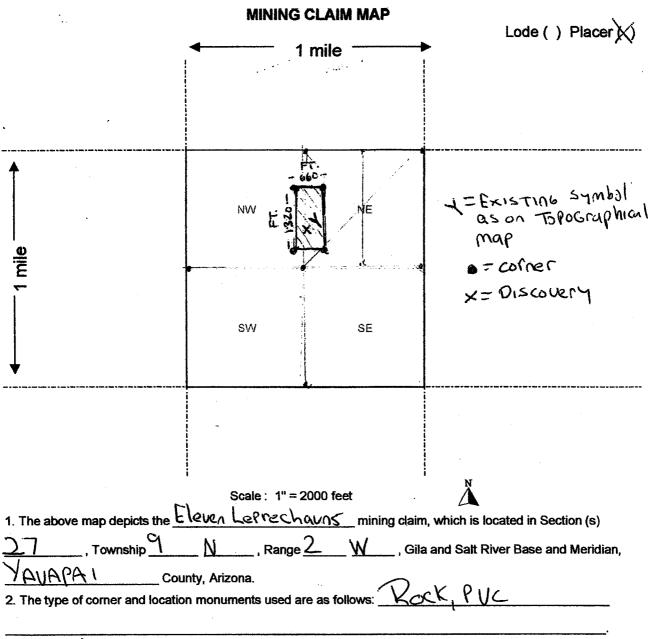
5 Annual Filings



DATA		MTP Checked by
	APR 11 2012 pa	GEO Checked by
LEAD SERIAL NU	MBER AMC 4/4	thru AMC
# OF CLAIMS &	TYPE	CHARGES
#	LODE	Location Fee @ $$34 = $$
#	_ PLACER	Processing Fee @ \$15 = \$
#	_ ASSOCIATION PLACER	Maintenance Fee @ \$140 = \$ /40
#	_ MILL SITE	Overage (+) \$
#	TUNNEL SITE	Shortage (-) \$
		Other Fees \$
		TOTAL \$ 18900
ARE THERE ENOU	UGH LOCATORS?	
Yes (X)	No ()	
DOCUMENTS RE	CEIVED VIA -	TIMELY FILED?
Over-the-	-Counter (X) Mail ()	Yes (X) No ()
LEGAL DESCRIPT	TION - T $9N$ R	SEC
		SEC
		SEC
	T R	SEC
BLM ()	\langle) FOREST SERVICE () _	SUBJ TO PL 359: Yes () No ()
)
) SRHA () OTHER () SHRA Lands? N/A () Yes () No ()
	MINERALS ON BLM LANDS RE	QUIRE OPENING ORDERS FROM 1944 TO 1993 N/A ()
		ALLY VOID () PVT MINERALS () WITHDRAWN LANDS ()
Claimant ackno	owledges that portions of th	ne following claims(s) site(s) may be void or voidable.
Printed Name	of Claimant	Signature of Claimant
****		NAL ADJUDICATION ************************************
	DATE <u>6/23</u>	5/2012 INITIALS TS

LOCATION NOTICE FOR PLACER MINING CLAIM			2	
NOTICE IS HEREBY GIVEN that the Eleven Leprechauns		70)17 A	; z
placer mining claim has been located by	BLM Date	10E	APR -	AZ S
Rodney Fitzhugh whose current mailing	Stamp	PHOENIX.	2	E V
address is 7360 Les Brown		AZ	Ū	SED SED
PEOLIA, AZ 85345		14	₹.	FICE
The general course of this claim is N +o S	h to hand it is	situated in		
AUAPAI County, Arizona.				
This claim is 1320 feet in length and 660	feet in width	. This claim	runs fr	om the
location monument on which this location notice is posted approximate	_			
· ·			1	
direction to the South end line and 1040 feet in a North	direction to	o the <u>(V)</u>	44	end line
This claim is marked by four monuments, one at each corner of the cla	im.			
The location monument on which this notice is posted is situate	ed within Section	on 2-7	_, Tow	nship
$\frac{9}{N}$, Range $\frac{2}{N}$, Gila Salt River Base and Mer	dian, Arizona.	This claim	encomp	asses
portions of the following legal subdivision(s) if located by legal subdivis				
section (s), Township (s) and Range (s) NE, NW, 27, 9N		mig quaita		(0),
,G	ila Salt River E	Base and M	eridian,	Arizona.
The locality of this claim with reference to some natural object	or permanent r	nonument :	and add	litional
information (if any) concerning its locality are as follows: PROPOX 1	nately	1/10 01	ta	mile
Sw from Golden P				
30 HOW (30,000)	1010	CICCE		,
757 0.		7		 .
DATED AND POSTED on the ground this 157 day of Pri		14.		
LOCATOR(s) Ludney + 1+2hu	<u>م۲</u>			
\		1		MCF102 July 2005
		_		,

This form is available from the Arizona Department of Mines & Mineral Resources and may be reproduced.



3. The bearings and distances in degrees and feet between claim corners are as depicted on the map.

Form MCF100a Revised July 2005

This form is available from the Arizona Department of Mines & Mineral Resources and may be reproduced.

DEPARTMENT OF INTERIOR BUREAU OF LAND MANAGEMENT

RUN DATE:

04/05/2012 Page 1 of 1

Input Parameters for Geographic Report with Land

System Id = CR

Admin State = AZ

Geo State =

Casetype Begins With

Case Disp Txt = AUTHORIZED, CANCELLED, EXPIRED, PENDING, REJECTED, RELINQUISHED, VOID, WITHDRAWN

Mer Twp Rng = 14 0090N 0020W

Section = 027,999

Mtrs =

Commodity =

Commodity Txt =

Pending Org =

Pend Org Decode =

Total Rows Returned:

Λ

TOWNSHIP 9 NORTH RANGE 2 WEST OF THE GILA AND SALT RIVER MERIDIAN, ARIZONA

YAVAPAI COUNTY

STATUS OF PUBLIC DOMAIN LAND AND MINERAL TITLES 4 39.32 3 39.94 2 39.90 1 39.86 4 39.86 2 39.86 2 39.86 1 39.88 4 39.91 3 39.88 2 40.04 1 40.11 4 40.11 3 40.05 2 39.99 1 39.93 4 39.93 3 40.00 2 40.06 1 40.15 SEE SUPPLEMENTAL PLAT 5 39.31+ INDEX TO SEGREGATED TRACTS 6 39.27 RESURVEY ORIGINAL SURVEY AZA 23085-B WD Recon 7 39.24 852780 1028366 D/C All Min 56 9/15/1920 39.25 AZA 23085-B WD Recon 39 30 852780 D/C All Min 11 12 3 39.36 2 36.02 30.23 AZA 23085-B WD Recon 30.52 23 13.6442 0/c 1537 (MS) 35.15 20.083 FOR ORDERS AFFECTING DISPOSAL OR USE OF UNIDENTIFIED LANDS WITHDRAWN FOR CLASSIFICATION, 4 39.41 MINERALS, WATER AND/OR OTHER PUBLIC PURPOSES, REFER TO INDEX OF MISCELLANEOUS DOCUMENTS. 936944 2 D/C All Min 936944 D/C All Min IL 213 IL 185 DIST NO 2 MDS 237 NE 2 39.49 239 SW 14 73 39.51 → 16 15 18 17 A ZA 23085-8 WD Recon All Min 936486 4 39.55 WD Recon IL 78 D/C IL 185 39.56 2 39.58 20 3 39.58 MS 2594 114519 39.60 1L 213 1L 91 2 12.83 (Min Only) 02-95-0043 1 33.47 838287 D/C All Min Lot 1259 (MS) 68.34 (33.92) 29189 0/C 4 33.09 5 39.72+ 28 27 26 25 29 -30 6 39.78 1025378 4 D/C 39.82 MS1199 02-64-01 28105 7 39 88 36 3 34,79 + 38,48 34 5 59 92 28106 D/C 4 39.98 1L 91 02-64-0111 0/C IL 94 D/C SG 9/15/1920 34'04'04"N Lat 112'24'45"W Long CURRENT TO WARNING STATEMENT
This plot is the Bureou's Record of Title, and should be used only as a graphic display of the township survey data. Records herean do not reflect title changes which may have been affected by lateral movements of rivers or other badies of wate Refer to the codestral surveys for official surray information. SCALE in chains 10 5 0 10 20 30

Run Date: 07/23/18

DEPARTMENT OF THE INTERIOR BUREAU OF LAND MANAGEMENT MINING CLAIMS

MC Maintenance Fees Paid Through the BLM Pay Portal

CBS Receipt: 4090318

Printed For Lead File # AMC414884

Run Time: 04:31 PM

Agency Tracking ID: 1518894106

Number of BLM Serial Nr: 1

Assessment Year: 2019

Paid On: 02/17/2018

Total Amount Paid: \$155.00

Claim Name	BLM Serial No	Lead File No	Amount Paid
ELEVEN LEPRECHAUNS	AMC414884	AMC414884	\$155.00

United States Department of the Interior Bureau of Land Management

Receipt

BUSINESS & SUPPORT SVCS DIV ONE N CENTRAL AVE SUITE 800 PHOENIX, AZ 85004 -4427

No:

4090318

Phone: 602-417-9200

Date of Transaction: 02/17/2018

Transaction #: 4202526

CUSTOMER:

RODNEY FITZHUGH 7360 W. BROWN STREET PEORIA,AZ 85345 US

LINE #	QTY	DESCRIPTION	REMARKS	UNIT PRICE	TOTAL
1	1.00	LOCATABLE MINERALS / MINING CLAIMS- NOT NEW-UNADJUD,ONE AUTH NO. ONLY / MINING CLAIM MONEY RECEIVED CASES: AMC414884/\$155.00		- n/a -	155.00
			TOTA	AL:	\$155.00

	PAYMENT INFORMATION								
NOTE: I	tems will appear on o	credit card statement as "BLM O Mining	Claim".						
1	AMOUNT:	155.00	POSTMARKED:	N/A					
	TYPE:	CREDIT CARD	RECEIVED:	02/17/2018					
		RODNEY FITZHUGH 7360 W. BROWN STREET PEORIA AZ 85345 US							
		XXXXXXXXXXXX6777	AUTH CODE:	050567					
	NAME ON CARD:	RODNEY FITZHUGH							
	SIGNATURE:								

REMARKS	

This receipt was generated by the automated BLM Collections and Billing System and is a paper representation of a portion of the official electronic record contained therein.

Run Date: 09/05/17

DEPARTMENT OF THE INTERIOR BUREAU OF LAND MANAGEMENT MINING CLAIMS

MC Maintenance Fees Paid Through the BLM Pay Portal

CBS Receipt: 3965428

Printed For Lead File # AMC414884

Run Time: 02:33 PM

Agency Tracking ID: 1504051094

Assessment Year: 2018

Paid On: 08/29/2017

Number of BLM Serial Nr: 4

Total Amount Paid: \$775.00

Claim Name	BLM Serial No	Lead File No	Amount Paid
LUCKY CHARMS	AMC405526	AMC405526	\$310.00
ELEVEN LEPRECHAUNS	AMC414884	AMC414884	\$155.00
IRISH PAUL BUNYAN	AMC415396	AMC415396	\$155.00
LIONS GOLD 3	AMC433590	AMC433590	\$155.00

United States Department of the Interior Bureau of Land Management

Receipt

BUSINESS & SUPPORT SVCS DIV ONE N CENTRAL AVE SUITE 800 PHOENIX, AZ 85004 -4427

No:

3965428

3 Phone: 602-417-9200

Transaction #: 4075304

Date of Transaction: 08/29/2017

CUSTOMER:

RODNEY FITZHUGH

7360 WEST BROWN STREET

PEORIA, AZ 85345 US

LINE #	QTY	DESCRIPTION	REMARKS	UNIT PRICE	TOTAL
1	1.00	LOCATABLE MINERALS / MINING CLAIMS- NOT NEW-UNADJUD,ONE AUTH NO. ONLY / MINING CLAIM MONEY RECEIVED CASES: AMC414884/\$775.00		- n/a -	775.00
			TOTA	AL:	\$775.00

	PAYMENT INFORMATION								
		PAYMENT INFORMATION							
NOTE: It	NOTE: Items will appear on credit card statement as "BLM O Mining Claim".								
1	AMOUNT:	775.00	POSTMARKED:	N/A					
	TYPE:	CREDIT CARD	RECEIVED:	08/29/2017					
* *	The second contraction	RODNEY FITZHUGH 7360 WEST BROWN STREET PEORIA AZ 85345 US	,						
	CARD NO:	XXXXXXXXXXXX8924	AUTH CODE:	029812					
	NAME ON CARD:	RODNEY FITZHUGH	0						
	EXPIRES:	03/2021							
	SIGNATURE:								

REMAI	RKS	
3 2		

This receipt was generated by the automated BLM Collections and Billing System and is a paper representation of a portion of the official electronic record contained therein.

Run Date: 05/03/16

DEPARTMENT OF THE INTERIOR BUREAU OF LAND MANAGEMENT MINING CLAIMS

MC Maintenance Fees Paid Through the BLM Pay Portal

CBS Receipt: 3548443

Printed For Lead File # AMC414884

Run Time: 10:58 AM

Agency Tracking ID: 1461972088

Assessment Year: 2017

Number of BLM Serial Nr: 1

Paid On: 04/29/2016

Total Amount Paid: \$155.00

Claim Name	BLM Serial No	Lead File No	Amount Paid
ELEVEN LEPRECHAUNS	AMC414884	AMC414884	\$155.00

United States Department of the Interior Bureau of Land Management

Receipt

BUSINESS & SUPPORT SVCS DIV ONE N CENTRAL AVE SUITE 800 PHOENIX, AZ 85004 -4427

No:

3548443

Phone: (602) 417-9200

Transaction #: 3650908

Date of Transaction: 04/29/2016

CUSTOMER:

RODNEY FITZHUGH 7360 W. BROWN PEORIA,AZ 85345 US

LINE #	QTY	DESCRIPTION	REMARKS	UNIT PRICE	TOTAL
1	1.00	LOCATABLE MINERALS / MINING CLAIMS- NOT NEW-UNADJUD,ONE AUTH NO. ONLY / MINING CLAIM MONEY RECEIVED CASES: AMC414884/\$155.00	,	- n/a -	155.00
		*	TOTA	AL:	\$155.00

	PAYMENT INFORMATION							
NOTE: It	tems will appear on o	credit card statement as "BLM O Mining	Claim".					
1 AMOUNT: 155.00 POSTMARKED: N/A								
	TYPE:	CREDIT CARD	RECEIVED: 04/29/2016					
		RODNEY FITZHUGH 7360 W. BROWN PEORIA AZ 85345 US						
	CARD NO:	XXXXXXXXXXXX8924	AUTH CODE: 029562					
	NAME ON CARD:	RODNEY FITZHUGH						
	EXPIRES:	09/2016						
	SIGNATURE:							

REMARKS	

This receipt was generated by the automated BLM Collections and Billing System and is a paper representation of a portion of the official electronic record contained therein.

136	drey o		OFFICIAL R RODNEY FITZI	5 1 :56 PM Hoffman RECORDS OF YAVE HUGH	APAI COUNT	ge: 1 of 2 Y \$15.00
☐ Ch	one:	nis is a change of address.			40552 <mark>414884</mark> 415396 417976	
FFIDA	VIT OF PER	FORMANCE OF ANNUAL V	NORK			
ity tate At ghteen S.C. 1	e at (Address L Zip & S3 years of age, 001 pertaining ccording to th	county of Maricoff Fitzhugh County Mo County Mo and that all of the facts set of the filing of false, fictitious the best of my knowledge, info address (If not shown in Item	epose and say that I am a forth in this affidavit, subjust, or fraudulent statemen	BLM Date Stamp a citizen of the Uect to the provisions with the Unite	nited States ons and per d States, and	RECEIVED REC
That I	am personally of the owner(acquainted with the mining s) of said claim(s). Said cont (optional) Mining District;	iguous group of claims, in	sted on this docu	re made by iment, are s	and at the situated in the
Line No.	AMC NUMBER	CLAIM/SITE NAME	COUNTY RECORDER DATA (If available)	TWP	RNG	SEC
1	405526	Lucky Charms	BK-4800 P-291	8N	ZW	12
2	414884	ELGUENLEPRECHAM		qN	2W	27
3	415396	IRISH Paul BUNYAN	BK-4879 P-131	90	2W	27
4	417976	BIG BULL	BK-4911 8.902	911	2W	25/36
5				1		
6						

Form: MCF108 Revised July 2014 Page 1 of 2

	BLM Date Stamp	HOENIX, ARIZ	RECEIVED ARECEIVED 2015 NOV 23 A
7			
8			2
9			+
10			
work to ensure some to	orm the work and improvements describ	ped herein:	d debris,
9. Dated: //- \/- 15 Signature:	my Htylen		
SUBSCRIBED AND SWORN TO before me, a Notary By: Rodney FitzHugh	Public, this 4 PM day of No	venter	0 15
Notary Public Charles (My Commission Expires 5 – 12 – 17	Mari	Andrei Marg Notary Put icopa County omm. Expires	olic Arizona
Bureau of Land Management Arizona State Office www.blm.gov/az	No. of Claims: $4 \times 10 Check No.: Init. 4 Receipt No.: 3437364 For BLM Use Only		0

Form: MCF108 Revised July 2014 Page 2 of 2

United States Department of the Interior Bureau of Land Management

Receipt

LANDS/RECREATION & PLANNING ONE N CENTRAL AVE PHOENIX, AZ 85004 -2203

Phone: 602-417-9200

No:

3437384

Transaction #: 3536594
Date of Transaction: 11/23/2015

CUSTOMER:

RODNEY FITZHUGH
7360 W BROWN ST
PEORIA,AZ 85345-6808 US

LINE #	QTY	DESCRIPTION	REMARKS	UNIT PRICE	TOTAL
1	1.00	LOCATABLE MINERALS / MINING CLAIMS- NOT NEW-UNADJUD,ONE AUTH NO. ONLY / MINING CLAIM MONEY RECEIVED CASES: AMC405526/\$40.00	PROOF OF LABOR/4	- n/a -	40.00
		,	ТОТА	AT.	\$40.00

		PAYMENT INFORMATION						
NOTE: It	NOTE: Items will appear on credit card statement as "Bureau of Land Mgmt CO".							
1	AMOUNT:	40.00	POSTMARKED:	N/A				
	TYPE:	CREDIT CARD	RECEIVED:	11/23/2015				
	NAME:	FITZHUGH, RODNEY 7360 W BROWN ST PEORIA AZ 85345-6808 US						
		XXXXXXXXXXXX6777	AUTH CODE:	624969				
	NAME ON CARD:	RODNEY A FITZHUGH						
	EXPIRES:	10/2017						
	SIGNATURE:							

REMARKS	
	*/

This receipt was generated by the automated BLM Collections and Billing System and is a paper representation of a portion of the official electronic record contained therein.

COURTESY NOTICE

A small miner's maintenance fee waiver certification was filed for these claims, AMC405526, 414884, 415396, & 417976, for the 2015 assessment year, which began on September 1, 2014, and ended September 1, 2015. Therefore, pursuant to regulations found at 43 CFR 3835.16 and 3835.31, an affidavit of labor must be filed for the 2015 assessment year **on or before December 30, 2015**, along with a \$10 processing fee **per claim**. If the affidavit of labor is not received by December 30, 2015, the claims will be **closed**.

Although the maintenance fees were paid for the claims for the 2016 assessment year this does not relieve the requirement to file the affidavit of labor for the 2015 assessment year, (for the time period covered by the waiver), which is due on or before December 30, 2015.

2015 NOV 23 A 9: 16

Run Date: 09/18/15

Run Time:

12:22 PM

DEPARTMENT OF THE INTERIOR BUREAU OF LAND MANAGEMENT MC FLPMA Documents Required Maintenance Fee Payment with Pending 480/481 for Previous Year

Lead File Number: AMC405526

FITZHUGH RODNEY KROLIK LASZLO 7360 W BROWN ST

7258 W LONE TREE TRL

PEORIA, AZ 85345-6808 PEORIA, AZ 85383-3081

Pend Serial Pd In Pend **Case Type** MF Due Asmt Claim Name Year MF Pay Date Number 480 481 Full Year ✓AMC405526 **PLACER LUCKY CHARMS** 2016 480 310 Υ 2015 08/30/2015

Run Time:

12:22 PM

DEPARTMENT OF THE INTERIOR BUREAU OF LAND MANAGEMENT MC FLPMA Documents Required Maintenance Fee Payment with Pending 480/481 for Previous Year

Lead File Number: AMC414884

FITZHUGH RODNEY

7360 W BROWN ST

PEORIA, AZ 85345-6808

Serial Number	Case Type	Claim Name	Year	MF Pay Date	Pend 480 481	MF Due	Pd In Full	Pend Asmt Year
✓AMC414884	PLACER	ELEVEN LEPRECHAU	2016	07/19/2015	480	155	Υ	2015

Run Time:

12:22 PM

DEPARTMENT OF THE INTERIOR BUREAU OF LAND MANAGEMENT MC FLPMA Documents Required Maintenance Fee Payment with Pending 480/481 for Previous Year

Lead File Number: AMC415396

FITZHUGH RODNEY

7360 W BROWN ST

PEORIA, AZ 85345-6808

Serial Number	Case Type	Claim Name	Year	MF Pay Date	Pend 480 481	MF Due	Pd In Full	Pend Asmt Year
✓AMC415396	PLACER	IRISH PAUL BUNYAN	2016	06/27/2015	480	155	Υ	2015

Run Time:

12:22 PM

DEPARTMENT OF THE INTERIOR BUREAU OF LAND MANAGEMENT MC FLPMA Documents Required Maintenance Fee Payment with Pending 480/481 for Previous Year

Lead File Number: AMC417976

FITZHUGH RODNEY

HARPER ADAM KROLIK LASZLO

WILSON QUINN A

7360 W BROWN ST

1000 N ARIZOLA RD APT 708 7258 W LONE TREE TRL

3525 E SHAEFFER AVE

PEORIA, AZ 85345-6808

CASA GRANDE, AZ 85122-6022

PEORIA, AZ 85383-3081 KINGMAN, AZ 86409-2253

Serial Number	Case Type	Claim Name	Year	MF Pay Date	Pend 480 481	MF Due	Pd In Full	Pend Asmt Year
√AMC417976	PLACER	BIG BULL	2016	08/28/2015	480	155	Υ	2015

Form 3830-2 (October 2013)

UNITED STATES 6// DEPARTMENT OF THE INTERIOR BUREAU OF LAND MANAGEMENT

MAINTENANCE FEE WAIVER CERTIFICATION

JMJ

FORM APPROVED OMB NO. 1004-0114 Expires: October 31, 2016

414884

SEE INSTRUCTIONS ON PAGE 2

- This small miner waiver is filed for the assessment year beginning on September 1, 2014 and ending on September 1, 2015.
 The undersigned and all related parties owned ten or fewer mining claims, mill, or tunnel sites located and maintained on Federal lands in the United States of America on September 1, 2014.
- 3. The undersigned have performed the assessment work required by law for each mining claim listed prior to filing this waiver and understand that by filing this form, the undersigned must file an affidavit of assessment work with the Bureau of Land Management (BLM) by the December 30th following the filing of this waiver.
- 4. The undersigned understand that if the assessment work obligation has not yet come due under 30 U.S.C. 28 (for those claims in their first assessment year only), a notice of intent to hold reciting this condition must be recorded by the December 30th following the filing of this waiver.
- 5. The undersigned understand that mill and tunnel sites may also be listed on this waiver and be waived from payment of the maintenance fee, and that a notice of intent to hold for these sites is required to be filled with the BLM by the December 30th following the filing of this waiver.
- 5. The undersigned understand and acknowledge that pursuant to 43 U.S.C. 1212 and 18 U.S.C. 1001, the filing or recording of a false, fictitious, or fraudulent document with the BLM may result in a fine of up to \$250,000, a prison term not to exceed five years, or both.
- 7. The mining claims, mill or tunnel sites for which this waiver from payment of the maintenance fees is requested are:

CLAIM OR SITE NAME	BLM RI	ECORDATION SERIAL NUMBER
Eleven Leprechauns	/ AMC414884	
2. Irish Paul Bunyan	-AMC415435	
3.		111111 113 390
4.		·
5.		
6.		
7.		
8.		
9.		
10.		
The owner(s) (claimants) of the above mining claims and sites are:		11/
Rodney Fitzhugh	I al ma A	Hall and
(Owner's Name - Please Print) 7360 W. Brown	Peoria (Own	ner's Signature) AZ 85345
(Owner's Mailing Address)	(City)	(State) (Zip Code)
(Owner's Name - Please Print)	(Owr	ner's Signature)
(Owner's Mailing Address)	(City)	H(State) (Zip Code) OE AZE
(Owner's Name - Please Print)	(Own	per's Signature)
(Owner's Mailing Address)	(City)	No Code) State State
(Owner's Name - Please Print)	Ja 22 Cown	er's Signature)
(Owner's Mailing Address) Continued on page 2)	(City) SE	(Zip Code)

	Recorded Retur Fitzhugh	n Document to:				710
7360 W						
Peoria,	AZ 85345					
☐ CI	neck here is this	is a change of address.				
Teleph	one: 623-217-6	748				
E-mail	address: azgolo	dpros@gmail.com				
AFFIDA	AVIT OF PERF	ORMANCE OF ANNUAL V	VORK			
1. State	of Arizona, Co	unty of Maricopa	SS:	BLM	PHOENIX. ARIZON	1 h 107
2. I (Na	me) Rodney Fit	zhugh		Date	Z	AUG XX
		7360 W. Brown		Stamp	×	AZ STATE
					R	7 1.1
City Pe	oria	County Maric	copa		ONA	OFFIC
correct 4. Owne	according to the	and that all of the facts set to the filing of false, fictitiou best of my knowledge, infe ddress (If not shown in Iten	or fraudulent stateme ormation and belief. ns 1-3 above).	nts with the Unite	ed States, an	e true and
5. That	am personally of the owner(s	acquainted with the mining) of said claim(s). Said con	claim(s). The work and tiguous group of claims,	improvements we listed on this doc	ere made by ument, are s	and at the ituated in th
		_ (optional) Mining District;			y, Arizona.	
Line No.		CLAIM/SITE NAME	COUNTY RECORDE DATA (If available)	R TWP	RNG	SEC
1	AMC414884	ELEVEN LEPRECHAUNS	Book 4875 Page 985	9N	2W	27
1	AMC415396					27
2		Irish Paul Bunyan	Book 4879 Page131	9N	2W	27
3		Irish Paul Bunyan	Book 4879 Page131	9N	2W	
		Irish Paul Bunyan	Book 4879 Page131	9N	2W	
3		Irish Paul Bunyan	Book 4879 Page131	9N	2W	

Form: MCF108 Revised Jan. 2006 Page 1 of 2



			BL Da Sta		PHOENIX, ARIZONA	1014 AUS 29 A 9: 08	RECEIVED AZ STATE OFFICE
7							
8							
9							
10							
upon s a conti 7. Tha	t the following p Rodney Fitzhu	upon one or more of a contiguon one or more of a contiguous for the benefit of all, no persons were employed to persons w	form the work and imp	or the benefit of all on work.	l, wholly or pa	artly outsi	med ide of
-							
9. Date	ed: B-27-14	Signature: Col	In It last				
SUBS	CRIBED AND S	SWORN TO before me, a Nota	ry Patolic, this _ 28	th Hay of Ar	ignust 20	- V I	-
ву:	Rodney 7	itzhuan		day or 10	2 001 20		
Notary	Public	ayra Ontlin		S THE LOCAL	Dayna Or		
My Cor	mmission Expire	es 4/29/2017			Notary F aricopa Cou	inty, Arizo	
Arizona	of Land Mana a State Office blm.gov	gement	No. of Claims: Check No.: 6 Receipt No.: 3 For BLM Use On	Init	Comm. Exp		

Form: MCF108 Revised Jan. 2006 Page 2 of 2 Form 3830-2 (October 2013)

UNITED STATES DEPARTMENT OF THE INTERIOR BUREAU OF LAND MANAGEMENT

MI

FORM APPROVED OMB NO. 1004-0114

Expires: October 31, 2016 4,05526

MAINTENANCE FEE WAIVER CERTIFICATION


SEE INSTRUCTIONS ON PAGE 2

- 1. This small miner waiver is filed for the assessment year beginning on September 1, 2014 and ending on September 1, 2015
- 2. The undersigned and all related parties owned ten or fewer mining claims, mill, or tunnel sites located and maintained on Federal lands in the United States of America on September 1, 2014.
- 3. The undersigned have performed the assessment work required by law for each mining claim listed prior to filing this waiver and understand that by filing this form, the undersigned must file an affidavit of assessment work with the Bureau of Land Management (BLM) by the December 30th following the filing of this waiver.
- 4. The undersigned understand that if the assessment work obligation has not yet come due under 30 U.S.C. 28 (for those claims in their first assessment year only), a notice of intent to hold reciting this condition must be recorded by the December 30th following the filing of this waiver.
- 5. The undersigned understand that mill and tunnel sites may also be listed on this waiver and be waived from payment of the maintenance fee, and that a notice of intent to hold for these sites is required to be filed with the BLM by the December 30th following the filing of this waiver.
- 6. The undersigned understand and acknowledge that pursuant to 43 U.S.C. 1212 and 18 U.S.C. 1001, the filing or recording of a false, fictitious, or fraudulent document with the BLM may result in a fine of up to \$250,000, a prison term not to exceed five years, or both.
- 7. The mining claims, mill or tunnel sites for which this waiver from payment of the maintenance fees is requested are:

CLAIM OR SITE NAME	BLM RECORI	DATION SERIAL NUMBER
Lucky Charms	✓ AMC405526	
2.		
3.		
4.		
5.		
6.		
7.		
8.		
9.		
10.		2
The owner(s) (claimants) of the above mining claims and sites are: Rodney Fitzhugh	And the	
(Owner's Name - Please Print)	(Owner's S	Signature)
7360 W. Brown	Peoria	AZ 85345
(Owner's Mailing Address)	(City)	(State) (Zip Code)
Laszlo Krolik (Jan & C	
(Owner's Name - Please Print)	(Owner's S	Signature = 3
7258 W. Lone Tree Tr.	Peoria	AZ 285383 2
(Owner's Mailing Address)	(City)	ZipTATE (ZipTATE) 29 A
(Owner's Name - Please Print)	(Owner's	Signature) 7 9 FF
(Owner's Mailing Address)	(City)	(State) ∞ (Zip Code)
(Owner's Name - Please Print)	(Owner's	Signature)
(Owner's Mailing Address)	(City)	(State) (Zip Code)

When F Rodney	Fitzhugh							
7360 W.						-1007		
Peoria, A	Z 85345							
☐ Ch	eck here is this	is a change of address.						
	ne: 623-217-67							
E-mail a	address: azgold	pros@gmail.com						
AFFIDA	VIT OF PERFO	PRMANCE OF ANNUAL W	/ORK			-	1	
1. State	of Arizona, Cou	ınty of Maricopa	ss:	BLM		PHOENIX, ARIZONA		3. 2.
2. I (Nar	ne) Rodney Fitz	thugh and Laszlo Krolik		Date		*	16 2	S
3. Resid	e at (Address)	7360 W. Brown and 7258 W	I LONE TREE TR	Stamp		A	٩	AZ STATE
						317	D	9
						\subseteq	<u>ب</u>	
	Z_Zip 85345 8	County Maric 85383 being duly sworn, de and that all of the facts set t	epose and say that I am			ited States	more that	an
State A eighteer J.S.C. 1 correct a	Z Zip 85345 8 years of age, a 001 pertaining to according to the		epose and say that I am forth in this affidavit, sub s, or fraudulent stateme			ited States	more that	an
State Age ighteer J.S.C. 1 correct at J. Owner St. Owner St. That I	Z Zip 85345 3 years of age, a 001 pertaining to the r's name and ac	being duly sworn, de and that all of the facts set to the filing of false, fictitiou best of my knowledge, infoddress (If not shown in Item acquainted with the mining of said claim(s). Said continuous and the state of the factor of the fact	epose and say that I am forth in this affidavit, sub is, or fraudulent stateme ormation and belief. ins 1-3 above)claim(s). The work and iguous group of claims,	improvement	e United	ited States ns and pen States, are	more the	an 18 d
State Age ighteer J.S.C. 1 correct at J. Owner St. Owner St. That I	Z Zip 85345 3 years of age, a 001 pertaining to the r's name and ac	being duly sworn, do and that all of the facts set to the filing of false, fictition best of my knowledge, inforderess (If not shown in Item	epose and say that I am forth in this affidavit, sub is, or fraudulent stateme ormation and belief. ins 1-3 above)claim(s). The work and iguous group of claims,	improvement	e United	ited States ns and pen States, are	more the	an 18 d
State Age ighteer J.S.C. 1 correct at J. Owner St. Owner St. That I	Z Zip 85345 8 years of age, a 001 pertaining to the coording to the r's name and acompany am personally a of the owner(s)	being duly sworn, de and that all of the facts set to the filing of false, fictitiou best of my knowledge, infoddress (If not shown in Item acquainted with the mining of said claim(s). Said continuous and the state of the factor of the fact	epose and say that I am forth in this affidavit, sub is, or fraudulent stateme ormation and belief. ins 1-3 above)claim(s). The work and iguous group of claims,	improveme	e United	ited States ns and pen States, are e made by ment, are s	more the	an 18 d
State Age ighteer J.S.C. 1 correct at J. Owner St. That I expense	Z Zip 85345 8 years of age, a 001 pertaining to according to the r's name and according to the am personally a of the owner(s)	being duly sworn, de and that all of the facts set to the filing of false, fictitiou best of my knowledge, information of the filing of said claim(s). Said content (optional) Mining District;	epose and say that I am forth in this affidavit, sub is, or fraudulent stateme ormation and belief. is 1-3 above)	improvements on the	e United ents were nis docur	ited States, and pen States, are e made by ment, are s	more the alties of the true and at the ituated in	an 18 d
State Age ighteer J.S.C. 1 Sorrect and I. Owner State I. Owner Sta	Z_Zip_85345 8 I years of age, a 001 pertaining to according to the r's name and according to the am personally a of the owner(s) AMC NUMBER	being duly sworn, de and that all of the facts set to the filing of false, fictitiou best of my knowledge, inforderess (If not shown in Item acquainted with the mining of said claim(s). Said cont (optional) Mining District;	epose and say that I am forth in this affidavit, sub is, or fraudulent stateme ormation and belief. is 1-3 above). claim(s). The work and iguous group of claims, COUNTY RECORDE DATA (If available)	improvements on the	ents werenis docur	e made by ment, are s	more the alties of the true and at the ituated in	an 18 d
State Ageighteer J.S.C. 1 correct age J. Owner J. That I expense	Z_Zip_85345 8 I years of age, a 001 pertaining to according to the r's name and according to the am personally a of the owner(s) AMC NUMBER	being duly sworn, de and that all of the facts set to the filing of false, fictitiou best of my knowledge, inforderess (If not shown in Item acquainted with the mining of said claim(s). Said cont (optional) Mining District;	epose and say that I am forth in this affidavit, sub is, or fraudulent stateme ormation and belief. is 1-3 above). claim(s). The work and iguous group of claims, COUNTY RECORDE DATA (If available)	improvements on the	ents werenis docur	e made by ment, are s	more the alties of the true and at the ituated in	an 18 d
State Age ighteer J.S.C. 1 correct at J. Owner St. That I expense No. 1	Z_Zip_85345 8 I years of age, a 001 pertaining to according to the r's name and according to the am personally a of the owner(s) AMC NUMBER	being duly sworn, de and that all of the facts set to the filing of false, fictitiou best of my knowledge, inforderess (If not shown in Item acquainted with the mining of said claim(s). Said cont (optional) Mining District;	epose and say that I am forth in this affidavit, sub is, or fraudulent stateme ormation and belief. is 1-3 above). claim(s). The work and iguous group of claims, COUNTY RECORDE DATA (If available)	improvements on the	ents werenis docur	e made by ment, are s	more the alties of the true and at the ituated in	an 18 d
State Age ighteer J.S.C. 1 correct at J. Owner St. That I expense No.	Z_Zip_85345 8 I years of age, a 001 pertaining to according to the r's name and according to the am personally a of the owner(s) AMC NUMBER	being duly sworn, de and that all of the facts set to the filing of false, fictitiou best of my knowledge, inforderess (If not shown in Item acquainted with the mining of said claim(s). Said cont (optional) Mining District;	epose and say that I am forth in this affidavit, sub is, or fraudulent stateme ormation and belief. is 1-3 above). claim(s). The work and iguous group of claims, COUNTY RECORDE DATA (If available)	improvements on the	ents werenis docur	e made by ment, are s	more the alties of the true and at the ituated in	an 18 d

Form: MCF108 Revised Jan. 2006 Page 1 of 2



	RECEIVED N AZ STATE OFFICE OHOENIX, ARIZONA BLM Date Stamp
7	
8	
9	
10	
September 1, 20 \ \tag{C} at least \$ \$ \$300.00 dollar upon said claim(s) or upon one or more of a contiguous a contiguous group of claims for the benefit of all, not in 7. That the following persons were employed to perform Rodney Fitzhugh and Laszlo Krolik 8. That the work and improvements performed were:	
9. Dated: 8/18/14 Signature: B	20th Artist
SUBSCRIBED AND SWORN TO before me, a Notary I	Public, this day of 414 UST 2019
Notary Public Day Con Cur	Dayna Ontiveros Notary Public
My Commission Expires 429/2017	Maricopa County, Arizona
Bureau of Land Management Arizona State Office www.az.blm.gov	No. of Claims: x \$10 = Check No.: Init Receipt No.:
	For BLM Use Only

Form: MCF108 Revised Jan. 2006 Page 2 of 2

When Recorded Return Document to:	BLM Date Stamp	PHOENIX. A	2014 AUG 29	RECEI M AZ SIA
Check here if this is a change of address. Telephone: 623-217-6748 E-mail Address 6260600000000000000000000000000000000		ARIZONA	0	VED E OFFICE
I (We) intend to hold the claims(s) and/or site(s) listed below for the cale file a Notice of Intent to Hold in the county where the claim (s) is located Reason for filing a Notice of Intent to Hold instead of an assessment wo Maintenance fee was paid to maintain claim(s) during this assessment will or tunnel sites. Claim(s) was located during the current assessment year. BLM has deferred assessment work (attach copy of decision grantic deferment including date petition was filed.)	l. rk filing (check one): nent year.	<i>N</i> e) ha		

Line No.	AMC NUMBER	CLAIM/SITE NAME	COUNTY RECORDER DATA (If available)	TWP	RNG	SEC
1	405526	Lucky Charms	BK4800 P 291	8N	2W	12
2						
3			1			
4						
5						
6						
7						
8						
9						
10						

Form: MCF110 Revised Jan.2006 Page 1 of 2

	Stamp NIX. AR	RECEIVED
3. Reside at (Address) 7360 W County County County Say that I am a citizen of the United States, more than notice, subject to the provisions and penalties of 18 I	State AZ Zip 8530 being duly sworn, depose an eighteen years of age, that all of the facts set forth in this U.S.C. 1001 pertaining to the filing of false, fictitious, or fraucect according to the best of my knowledge, information and be	dulent
Bureau of Land Management Arizona State Office www.az.blm.gov	No. of Claims: x \$10 = Check No: Init Receipt No.: For BLM Use Only	
STATE OF ARIZONA COUNTY OF MARICOPA SS This instrument was acknowledged before me the 28 day of August, 2014, by County Fizhugh and 1952	uo Kmlik	

NOTICE OF INTENTION TO HOLD MINING CLAIMS/SITES

NOTARY PUBLIC

page 2

Dayna Ontiveros
Notary Public
Maricopa County, Arizona
My Comm. Expires 04-29-17

Form: MCF110 Revised Jan. 2006 Page 2 of 2

United States Department of the Interior Bureau of Land Management

LANDS/RECREATION & PLANNING ONE N CENTRAL AVE PHOENIX, AZ 85004 -2203

Phone: 602-417-9200



Receipt

No:

3116803

Transaction #: 3208555

Date of Transaction: 08/29/2014

CUSTOMER:

RODNEY FITZHUGH 7360 W BROWN ST

PEORIA,AZ 85345-6808 US

LINE #	QTY	DESCRIPTION	REMARKS	UNIT PRICE	TOTAL
1	1.00		POL 2014/3 WAV NOI 2014/1 WAV	- n/a -	40.00
			TOTA	AL:	\$40.00

	PAYMENT INFORMATION							
NOTE: It	NOTE: Items will appear on credit card statement as "Bureau of Land Mgmt CO".							
1	1 AMOUNT: 40.00 POSTMARKED: N/A							
	TYPE:	CREDIT CARD	RECEIVED:	08/29/2014				
	NAME:	FITZHUGH, RODNEY 7360 W BROWN ST PEORIA AZ 85345-6808 US						
	CARD NO:	XXXXXXXXXXXX6443	AUTH CODE:	853394				
	NAME ON CARD:	RODNEY A FITZHUGH	*					
	EXPIRES:	03/2016						
	SIGNATURE:							

REMARKS	

Amc	414884
	415396

Check here is this is a change of address.				415396
-mail address:				5 3
State of Arizona, County of Marico County of Harizona, County of Fit Thurst Reside at (Address) 7360 W. B. County Marity Peor 100 County	epose and say that I am a forth in this affidavit, subjects, or fraudulent statements formation and belief.	ct to the provisions with the United	ARIZONA mited States ons and pen	LM AZ STATE OFFICE more than alties of 18 et rue and
That I am personally acquainted with the mining xpense of the owner(s) of said claim(s). Said cont (optional) Mining District;	iguous group of claims, lis	sted on this docu	re made by iment, are s y, Arizona.	and at the situated in the
Line No. AMC NUMBER CLAIM/SITE NAME	COUNTY RECORDER DATA (If available)	ТWР	RNG	SEC
1 414884 ELEVEN LEPRECHAUS	Book 4875	9N	2W	27
2 415396 PUNYAN	@08K 4879	9N	ZW	27
4				1
7				
5				

Form: MCF108 Revised Jan. 2006 Page 1 of 2

	BLM Date Stamp		PHOENIX, ARIZONA	2013 DEC 20 P 12: 07	RECEIVED BLM AZ STATE OFFICE
7					
8					
9					
10					
7. That the following persons were employed to perform Radney F(+7hcgh 8. That the work and improvements performed were:	01	Idins	cfi	er Aj	
9. Dated: 12-20-13 Signature: Kong	11/10				
SUBSCRIBED AND SWORN TO before me, a Notary By: Rodney fitchigh Notary Public Faid Lubi My Commission Expires 03 - 09 - 201=	Public, this 20th	day of Dece	ZJ Notary P	20 /3 NID ZUBI ublic - Ariz ope Count niction Em CH 9, 2017	parea
Bureau of Land Management Arizona State Office www.az.blm.gov	No. of Claims: Check No.:	2 x \$10 2 Init. 6	= <u>2</u> 993	0 - 45 â	78

Form: MCF108 Revised Jan. 2006 Page 2 of 2

For BLM Use Only

United States Department of the Interior Bureau of Land Management

Receipt

LANDS/RECREATION & PLANNING ONE N CENTRAL AVE PHOENIX, AZ 85004 -2203

No:

2934528

Phone: 602-417-9200

Transaction #: 3022004

Date of Transaction: 12/20/2013

CUSTOMER:

RODNEY FITZHUGH 7360 W BROWN ST

PEORIA,AZ 85345-6808 US

LINE #	QTY	DESCRIPTION	REMARKS	UNIT PRICE	TOTAL
1	1.00	LOCATABLE MINERALS / MINING CLAIMS- NOT NEW-UNADJUD,ONE AUTH NO. ONLY / MINING CLAIM MONEY RECEIVED CASES: AMC414884/\$20.00	POL 2013/2	- n/a -	20.00
			TOTA	AL:	\$20.00

	PAYMENT INFORMATION							
NOTE: It	NOTE: Items will appear on credit card statement as "Bureau of Land Mgmt CO".							
1	1 AMOUNT: 20.00 POSTMARKED: N/A							
	TYPE:	CREDIT CARD	RECEIVED:	12/20/2013				
		FITZHUGH, RODNEY 7360 W BROWN ST PEORIA AZ 85345-6808 US						
	CARD NO:	XXXXXXXXXXXX6443	AUTH CODE:	880383				
	NAME ON CARD:	RODNEY A FITZHUGH						
	EXPIRES:	03/2016						
	SIGNATURE:							

REMARKS	

Form 3830-2 (September 2010)

UN D STATES DEPARTM OF THE INTERIOR **BUREAU OF LAND MANAGEMENT**

MAINTENANCE FEE WAIVER CERTIFICATION

Amc 414 88 FORM APPROVED OMB NO. 1004-0114

Amc 415396

Expires: August 31, 2013

SEE INSTRUCTIONS ON PAGE 2

TD1 ' 11 ' ' ' ' ' ' ' ' ' ' ' ' ' ' ' '		
This email miner waiver is filed for the government	1 ' ' ' ' ' ' ' ' ' ' ' ' ' ' ' ' ' ' '	
· 1 ms sman miner warver is rifed for the assessmen	II Vear neginning on Sentember 1 2013	and anding on Contambout 1 2014
. This small miner waiver is filed for the assessmen	it your organisms on acptember 1, 2015	and ending on September 1, 2014

2. The undersigned and all related parties owned ten or fewer mining claims, mill, or tunnel sites located and maintained on Federal lands in the United States of America on September 1, 2013

3. The undersigned have performed the assessment work required by law for each mining claim listed prior to filing this waiver and understand that by filing this form, an affidavit of assessment work must be recorded by the December 30th following the filing of this waiver.

4. The undersigned understand that if the assessment work obligation has not yet come due under 30 U.S.C. 28 (for those claims in their first assessment year only), a notice of intent to hold reciting this condition must be recorded by the December 30th following the filing of this waiver.

5. The undersigned understand that mill and tunnel sites may also be listed upon this waiver and be waived from payment of the maintenance fee, and that a notice of intent to hold for these sites is required to be recorded by the December 30th immediately following the filing of this waiver.

6. The undersigned understand and acknowledge that pursuant to 43 U.S.C. 1212 and 18 U.S.C. 1001, the filing or recording of a false, fictitious, or fraudulent document with the Bureau of Land Management may result in a fine of up to \$250,000, a prison term not to exceed five years, or both.

7. The mining claims, mill or tunnel sites for which this waiver from payment of the maintenance fees is requested are: CLAIM OR SITE NAME BLM RECORDATION SERIAL NUMBER 1. IRISH PAUL BUNYAN AMC415396 2. ELEVEN LEPRECHAUNS AMC414884 3. 4. 5. 6. 7. 8. Ģ. 10. 00 The owner(s) (claimants) of the above mining claims and sites are: **RODNEY FITZHUGH** (Owner's Name - Please Print) (Owner's Signature) 7360 W. BROWN STREET (Street or P.O. Box) **PEORIA** AZ 85345 (City) (State) (Zip Code) (Owner's Name - Please Print) (Owner's Signature) (Street or P.O. Box) (City) (State) (Zip Code) (Owner's Name - Please Print) (Owner's Signature) (Street or P.O. Box) (City) (State) (Zip Code) (Continued on page 2)

UNITED STATES DEPARTMENT OF THE INTERIOR BUREAU OF LAND MANAGEMENT

MAINTENANCE FEE PAYMENT FORM FOR PLACER MINING CLAIMS

Remitter Name: Rochey Fitzhugh Mailing Address: 7360 W. Brown City, State, Zip: Peorl A AZ 85345	BLIA AZ STATE 2013 AUG 28 / PHOENIX, ARI
Check here if this is a change of address.	N P QU
	FOR COUNTY RECORDER'S USE
	No. of claims 2
	Total due BLM \$ 700,00

- 1. The maintenance fee may be paid by cash, check, money order, Bureau of Land Management (BLM) Declining Deposit Account, or credit card (VISA, American Express, Discover, or MasterCard). Payments must be remitted to the BLM State Office where your claim or site is recorded and received on or before September 1. If the payment is mailed, the envelope must be postmarked by a bona fide delivery service on or before September 1 and received at the proper BLM State Office within 15 calendar days after the due date. Payments may also be made by telephone using a credit card. A complete listing of BLM State Offices with their addresses and phone numbers can be found at http://www.blm.gov.
- 2. The maintenance fee for the following claim(s) applies to the assessment year 2014.

	SERVICE OF THE PROPERTY OF THE			
	CLAINFNAMIR	BEWISERFAL NES	ACRESIN	PAVMINI PUBLICA Pari Therrom
			CLAIM	(Six Pastructions on Page 2)
1	KedPlacer	AMC 399131	60	\$1420.00
	LUCKY CHARMS	AMC405526	40	\$ 280.00
				·
ŀ		NO OF CLAIMS	2	
		AMOUNT	700	
		RECEIPT NO. 2	867042	
		• INIT. ** BLM-A	nct so**	

Use a separate sheet for additional claim names, serial numbers, and claimant names and addresses.

(Continued on page 2)

SEP 1 3 2C13

BY:

United States Department of the Interior Bureau of Land Management

Receipt

LANDS/RECREATION & PLANNING ONE N CENTRAL AVE PHOENIX, AZ 85004 -2203 Phone: 602-417-9200

No:

2867042

Transaction #: 2952978

Date of Transaction: 08/28/2013

CUSTOMER:

RODNEY FITZHUGH 7360 W BROWN ST

PEORIA, AZ 85345-6808 US

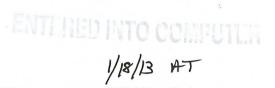
LINE #	QTY	DESCRIPTION	REMARKS	UNIT PRICE	TOTAL	
1	1.00	,	MAINT 2014/2 WAV	- n/a -	700.00	
	TOTAL: \$700.00					

	PAYMENT INFORMATION								
NOTE: It	OTE: Items will appear on credit card statement as "Bureau of Land Mgmt CO".								
1	AMOUNT:	700.00	POSTMARKED:	N/A					
	TYPE:	CREDIT CARD	RECEIVED:	08/28/2013					
		FITZHUGH, RODNEY 7360 W BROWN ST PEORIA AZ 85345-6808 US							
		XXXXXXXXXXXX6443	AUTH CODE:	510512					
	NAME ON CARD:	RODNEY A FITZHUGH							
	EXPIRES:	03/2016							
	SIGNATURE:								

DEMADIC
REMARKS

hen Red	corded Return	Document to:					
·							
l' Chec		s a change of address.			A	mc 414 415	884
						415	7396
-mail ad	dress:						
FFIDAV	IT OF PERFO	RMANCE OF ANNUAL WO	DRK				Section of the sectio
State o	f Arizona, Cou	nty of MARICOF	A ss:	BLM	ŗ		る西
		EY FITZHUG		Date Stamp	?	EC 26 P	manual parameter
		7360 W BRO		Stamp	· ·	ס בַּ	OD
						<u> </u>	
ity P	EORIA	County MA	RICOPA			OI	A
S.C. 10 orrect ac Owner	201 pertaining to the coording to the s name and accommodate and personally appropriate the owner(s)	and that all of the facts set for the filing of false, fictitious best of my knowledge, inforderess (If not shown in Item acquainted with the mining of said claim(s). Said continuous (optional) Mining District;	claim(s). The work and	improve	ments wer	States, are	true and
Line No.	AMC NUMBER	CLAIM/SITE NAME	DATA (If available)	ER	TWP	RNG	SEC
1	414884	Leprechauns	B4875P98	35	9 N	2W	27
2	415396	Irish Paul Bunyar	B4379P13	į .	9N	2W	27
3							
4							
5							
6							

Form: MCF108 Revised Jan. 2006 Page 1 of 2



				BLM Date Stamp		HOENIX. ARIZONA	2012 DEC 26 P 1: 29	RECEIVED RLM AZ STATE OFFICE	•
7									ĺ
8									İ
9									
10									
Septemipon sa continuation of the continuation	nber 1, 20 12 aid claim(s) or guous group o the following CODNEY the work and	dates starting at 12 o'clock noting at least \$ 300.22 report one or more of a continuous for the benefit of all, persons were employed to persons	guous group of cl not including the erform the work a	aims for the blocation work Ind improvem	penefit of all	bed he	y or pa	SE	ide of
	PROVEN	2 Signature: Folk	not At	10	-				
		SWORN TO before me, a N	otary Public, this	75 76	day of	Decer	وسطكا	712	-
Notary	Public Exponential	2(1)			My	No Maricon	son St otary P oa Cou , Expire	Inson Public nty, Arizon es 03-13-2	na 2015
Arizoı	u of Land Ma na State Offic az.blm.gov		Check N Receipt	Claims: 2 No.: CC No.: Temy Use Only	Init		<u>SC</u>		

Form: MCF108 Revised Jan. 2006 Page 2 of 2 Form 1370-18 (July 1984) UNITED STATES
DEPARTMENT OF THE INTERIOR
BUREAU OF LAND MANAGEMENT

No. 181630

Date 12/26/2012

TEMPORARY RECEIPT

Received \$ 20

On account of RODNey Fitz Hugh

AMC-414884, AMC 415396

Received from:

Rooney fitzhugh

Credit is subject to clearing of any checks This is not a permit, license, or lease.

ACCOUNTING OFFICE

Form 1370-18 (July 1984)

UNITED STATES DEPARTMENT OF THE INTERIOR BUREAU OF LAND MANACEMENT

No. 181630

TEMPORARY RECEIPT

Received \$ 2000 CC

On account of Rodney Fitz Hugh.

AMC-414884, AMC 415396

Received from: Rooney Fitzhugh

Credit is subject to clearing of any checks This is not a permit, license, or lease.

ACCOUNTING OFFICE

United States Department of the Interior Bureau of Land Management

Receipt

LANDS/RECREATION & PLANNING ONE N CENTRAL AVE PHOENIX, AZ 85004 -2203

Phone: 602-417-9200

No:

2714561

Transaction #: 2796935

Date of Transaction: 12/28/2012

ENTERED INTO COMPUTER

CUSTOMER:

RODNEY FITZHUGH 7360 W BROWN ST

PEORIA, AZ 85345-6808 US

LINE #	QTY	DESCRIPTION	REMARKS	UNIT PRICE	TOTAL
1	1.00	LOCATABLE MINERALS / MINING CLAIMS-NOT NEW-UNADJUD,ONE AUTH NO. ONLY / MINING CLAIM MONEY RECEIVED CASES: AMC414884/\$20.00	POL (2)	- n/a -	20.00
			TOTA	L:	\$20.00

	PAYMENT INFORMATION								
NOTE: Ite	IOTE: Items will appear on credit card statement as "Bureau of Land Mgmt CO".								
1	AMOUNT:	20.00	POSTMARKED:	N/A					
	TYPE:	CREDIT CARD	RECEIVED:	12/26/2012					
		FITZHUGH, RODNEY 7360 W BROWN ST PEORIA AZ 85345-6808 US							
	CARD NO:	XXXXXXXXXXXX7807	AUTH CODE:	711829					
	NAME ON CARD:	RODNEY FITZHUGH							
	EXPIRES:	06/2014							
	SIGNATURE:								

	REMARKS	
TEMP RECEIPT #181630		

Form 3830-2 (September 2010)

UNITED TES DEPARTMENT COLLE INTERIOR **BUREAU OF LAND MANAGEMENT**

Anc 414884 415 394

FORM APPROVED OMB NO. 1004-0114 Expires: August 31, 2013

MAINTENANCE FEE WAIVER CERTIFICATION

SEE INSTRUCTIONS ON PAGE 2

PB

1. This small miner waiver is filed for the assessment year beginning on September 1, 20 /2 and ending on September 1, 20 /3. 2. The undersigned and all related parties owned ten or fewer mining claims, mill, or tunnel sites located and maintained on Federal lands in the United States of America on September 1, 2017.

3. The undersigned have performed the assessment work required by law for each mining claim listed prior to filing this waiver and understand that by

4. The undersigned understand that if the assessment work obligation has not yet come due under 30 U.S.C. 28 (for those claims in their first assessment year only), a notice of intent to hold reciting this condition must be recorded by the December 30th following the filing of this waiver.

filing this form, an affidavit of assessment work must be recorded by the December 30th following the filing of this waiver.

5. The undersigned understand that mill and tunnel sites may also be listed upon this waiver and be waived from payment of the maintenance fee, and that a notice of intent to hold for these sites is required to be recorded by the December 30th immediately following the filing of this waiver.

6. The undersigned understand and acknowledge that pursuant to 43 U.S.C. 1212 and 18 U.S.C. 1001, the filing or recording of a false, fictitious, or

fraudulent document with the Bureau of Land Management may result in a fine of up to \$250,000, a prison term not to exceed five years, or both. 7. The mining claims, mill or tunnel sites for which this waiver from payment of the maintenance fees is requested are: CLAIM OR SITE NAME BLM RECORDATION SERIAL NUMBER 1. 2. 3. 4. 5. 6. 7. 8. 9. 10. The owner(s) (claimants) of the above mining claims and sites are: (Owner's Signature (State) (Owner's Name - Please Print) (Owner's Signature) (Street or P.O. Box) (City) (Zip Code) (State) (Owner's Name - Please Print) (Owner's Signature) (Street or P.O. Box) (City) (State) (Continued on page 2)

(Owner's Name - Please Print)	(Owr	er's Signature)	
			×
(Street or P.O. Box)	(City)	(State)	(Zip Code)
(Owner's Name - Please Print)	(Own	er's Signature)	
(Street or P.O. Box)	(City)	(State)	(Zip Code)
(Owner's Name - Please Print)	(Owner's Signature)		
(Street or P.O. Box)	(City)	(State)	(Zip Code)
(Owner's Name - Please Print)	(Owner's Signature)		
(Street or P.O. Box)	(City)	(State)	(Zip Code)

INSTRUCTIONS

- This certification is made under the provisions of §1744 of Title 43 and § 28-28k of Title 30 of the United States Code; and the regulations thereunder (43 CFR Part 3830).
- The claimant(s) must fill in the dates in paragraph 1 for the beginning and ending of the assessment year for which this waiver is sought.
- The claimant(s) must fill in the date in paragraph 2 for the beginning of the assessment year for which this waiver is sought. 3.
- All claim and site names and Bureau of Land Management (BLM) serial numbers must be listed for the mining claims, mill sites, and tunnel sites for which the waiver is sought.
- All owners of the mining claims, mill sites, and tunnel sites and their addresses must be given.
- This waiver form must be signed by all the claimants or their designated agent, in original form. If an agent is designated, a notarized designation of agent, signed by all of the claimants with proper address given, must be submitted with this waiver.
- This form must be filed no later than September 1st for the upcoming assessment year in the BLM State Office where the mining claims or sites are 7. recorded, or the waiver cannot be granted by the BLM. (Example: To obtain a waiver for the assessment year 2012, which begins on September 1, 2011, you must qualify for and file for a waiver no later than September 1, 2011, in the proper BLM State Office.)
- For all mining claims which require assessment work, you must record an affidavit of labor on or before the December 30th immediately following the filing of this waiver. For all other mining claims or sites waived, you must record a notice of intent to hold on or before the December 30th immediately following the filing of this waiver.
- Mill and tunnel sites may also be listed upon this waiver and be waived from payment of the maintenance fee. A notice of intent to hold for these sites is required to be filed by the December 30th following the filing of this waiver.

When Recorded Return Document to: When Recorded Return Document to: 1360 U. Braun Peoria A2 3534 Check here if this is a change of address.	BLM Date Stamp	PHOENIX, ARIZON	2017 AUG 28 P	BLM AZ STATE O	
Telephone:		0,	3	OFF OFF	1.
E-mail Address		\$	8	<u> </u>	
I (We) intend to hold the claims(s) and/or site(s) listed below for the caler file a Notice of Intent to Hold in the county where the claim (s) is located. Reason for filing a Notice of Intent to Hold instead of an assessment wor Maintenance fee was paid to maintain claim(s) during this assessment Mill or tunnel sites. Claim(s) was located during the current assessment year. BLM has deferred assessment work (attach copy of decision grantin deferment including date petition was filed.)	k filing (check ent year.	one):	l (We)) have file	ed or will

	T T	T			
NUMBER	CLAIM/SITE NAME	COUNTY RECORDER DATA (If available)	TWP	RNG	SEC
414884	Eleven Leprechaus	RK497586935	9N	24/	27
4/5396	Irish Pay Bungar	BK487996131	911		27
	,		7.9		
				·	
		NUMBER CLAIM/SITE NAME	I AND ADED I CLAIM/SITE NAME I COUNTY RECORDER	NUMBER CLAIM/SITE NAME DATA (If available) TWP	NUMBER CLAIM/SITE NAME DATA (If available) TWP RNG

NOTICE OF INTENTION TO HOLD MINING CLAIMS/S	SITES
Page 2	
bago -	BLM PH BLM
•	BLM P P P P P P P P P P P P P P P P P P P
	Stamp R AL STATE
	1X. 28
	AR TO TEST
	NA 28
	<i>></i> α π
MARICOAA	
1. State of Arizona, County of	
2.1 (Name) Lodge y F1+2hugh	
2 Regide at (Address) 7360 W. Brak	M denose and
	State Zip 3331 being duly sworn, depose and
City Correction of the United States, more than	eighteen years of age, that all of the facts set forth in this selection. S.C. 1001 pertaining to the filing of false, fictitious, or fraudulent according to the best of my knowledge, information and belief.
notice, subject to the provisions and penalties of 10 or	.S.C. 1001 pertaining to the filing of false, lictitudes, of induced in the second in the best of my knowledge, information and belief.
statements with the Office States, and the sum in Items 1	1-3 above).
4. Owner's name and address (If not shown in Items 1	1-0 450-07-
\sim	111
5. Dated: 3-28-/2 Signature:	Affect
5. Dated.	
ſ	No. of Claims: $\frac{2}{x} = x \cdot 10 = \frac{20}{x}$
	Check No: 1 Init. SC
Bureau of Land Management Arizona State Office	CHECK 140
www.az.blm.gov	Receipt No.: 26437

Form: MCF110 Revised Jan. 2006 Page 2 of 2

For BLM Use Only

United States Department of the Interior Bureau of Land Management

LANDS/RECREATION & PLANNING ONE N CENTRAL AVE

> PHOENIX, AZ 85004 -2203 Phone: 602-417-9200

No:

2643132

Receipt

Transaction #: 2723831

Date of Transaction: 08/28/2012

CUSTOMER:

RODNEY FITZHUGH 7360 W BROWN ST

PEORIA, AZ 85345-6808 US

LINE #	QTY	DESCRIPTION	REMARKS	UNIT PRICE	TOTAL
1	1.00	,	WAIVER & NOI (2)	- n/a -	20.00
	TOTAL: \$20.00				\$20.00

	PAYMENT INFORMATION					
NOTE: Ite	NOTE: Items will appear on credit card statement as "Bureau of Land Mgmt CO".					
1	AMOUNT:	20.00 POSTMARKED: N/A				
	TYPE:	CREDIT CARD	RECEIVED:	08/28/2012		
		FITZHUGH, RODNEY 7360 W BROWN ST PEORIA AZ 85345-6808 US				
	CARD NO:	XXXXXXXXXXXX5522	AUTH CODE:	349755		
	NAME ON CARD:	RODNEY A FITZHUGH				
	EXPIRES:	09/2014				
	SIGNATURE:			Y		

	REMARKS	
4		

NOTICE!!

These documents have been scanned!

Do not place un-scanned documents beneath this notice!

Do not remove this notice from this file!

GPO Jacket No. 560-102 Print Order 61540 Rise Business Services, LLC Job=AZ15 5/14/2019



Box Number= AZ15048



Claim Begin-End: AMC414884-AMC414884

6 Location Notices-Amendments and Supporting Documents

NO DOCUMENTS FOUND

NO DOCUMENTS FOUND NO DOCUMENTS FOUND